



## 90% DESIGN REVIEW

#### **PURPOSE**

Keep the community informed about the project:

- amenities, goals, and priorities;
- scope, duration, and timeline;
- and how the city will help maintain access during construction.

Materials and survey results from past presentations are available at <a href="main-street">projectketchum.org/main-street</a>



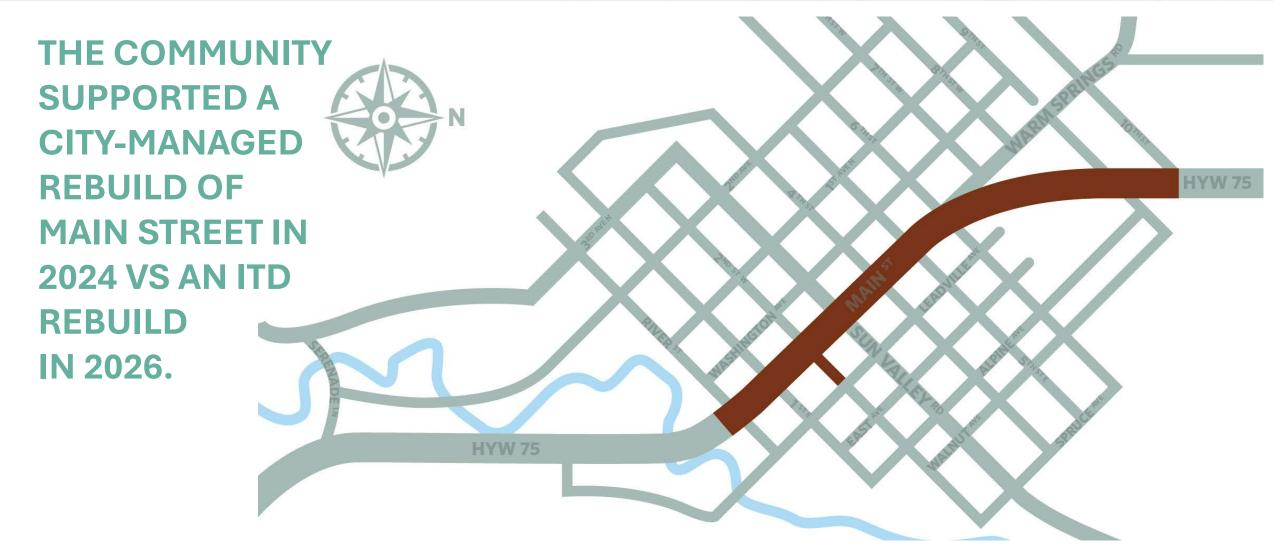
## 90% DESIGN REVIEW

#### **AGENDA**

- Progress and community feedback
- Current project scope
- Community impact



## PROGRESS AND COMMUNITY FEEDBACK





## PROGRESS AND COMMUNITY KURN FEEDBACK

#### **PROJECT GOALS**

- Improved traffic flow and reduced travel times
- Better ADA compliance
- Sidewalk reconstruction and pedestrian/cyclist improvements





## PROGRESS AND COMMUNITY FEEDBACK



#### **PROJECT GOALS** (continued)

- Bus stop amenities
- Art, history, and placemaking
- A roadway design that serves present and future need



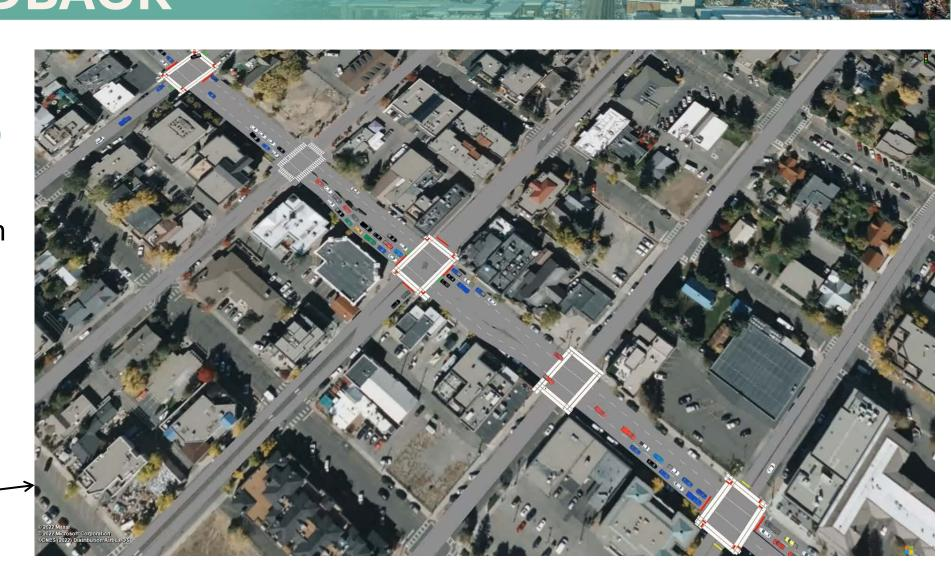


# PROGRESS AND COMMUNITY FEEDBACK

# IMPROVED TRAFFIC FLOW AND REDUCED TRAVEL TIMES

 Turn lanes at Sun Valley Road intersection to improve traffic flow

Simulation of new traffic flow and pedestrian crossing during peak traffic



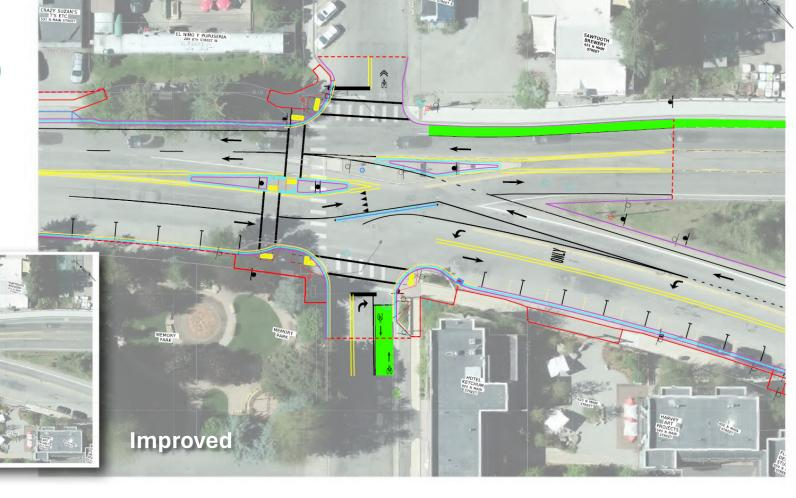


## PROGRESS AND COMMUNITY FEEDBACK

## IMPROVED TRAFFIC FLOW AND REDUCED TRAVEL TIMES (continued)

Current

 Modified 6th Street intersection for better traffic flow and safety



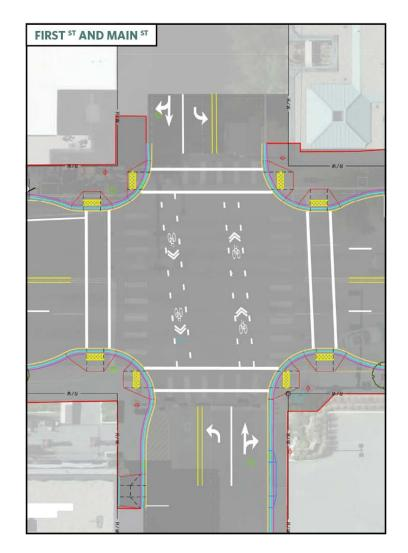


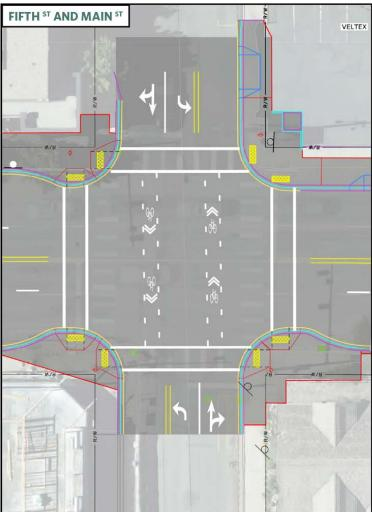
## PROGRESS AND COMMUNITY The main street of the progressian in the prog

#### IMPROVED TRAFFIC FLOW AND REDUCED TRAVEL TIMES

(continued)

 Designated turn lanes at 1st and 5th Streets



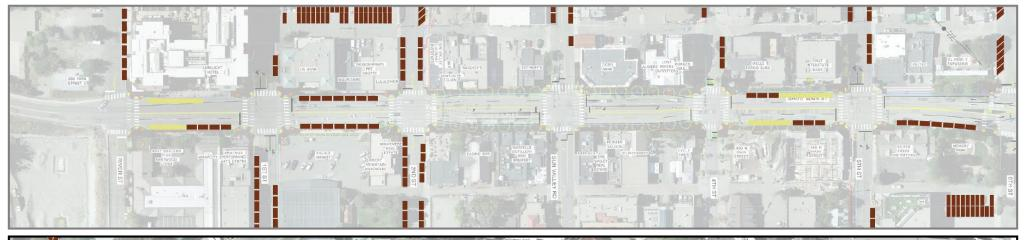




## PROGRESS AND COMMUNITY **FEEDBACK**

#### IMPROVED TRAFFIC FLOW AND REDUCED TRAVEL TIMES (continued)

 Tradeoff for improved traffic flow is 25 fewer parking spaces







## PROGRESS AND COMMUNITY The progress of the pr

#### **BETTER ADA COMPLIANCE**

- Intersection bulbouts for pedestrian safety and ADA compliance
- Shortening crossing distance to 10 ft



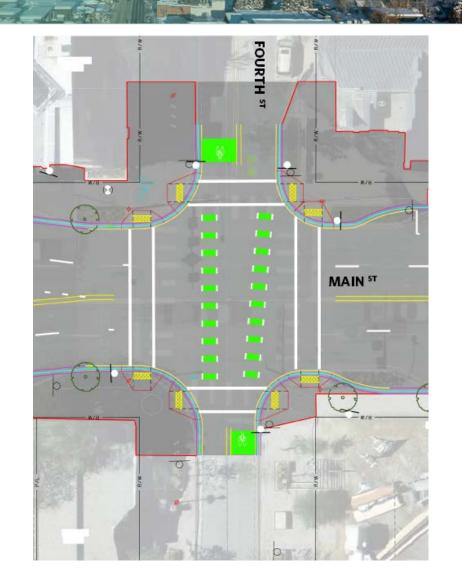




## PROGRESS AND COMMUNITY FEEDBACK FEEDBACK

#### **IMPROVEMENTS FOR CYCLISTS**

- More bike racks
- Bike buttons with bike box at 4th
- Bike crossing ladders at 1<sup>st</sup>, 4<sup>th</sup>, and 5<sup>th</sup>
- Multiuse path on Main Street from 6<sup>th</sup> to Cemetery
- Improved bike path connections at 6<sup>th</sup>
   Street intersections





## PROGRESS AND COMMUNITY The progressian street of the progressian stre

#### SIDEWALK AND PEDESTRIAN AMENITIES

 Improved sidewalk lighting with the ability to display flowering baskets and holiday lights

 Preference for sidewalk furnishings collection 2 (shown to the right)





## PROGRESS AND COMMUNITY KURN FEEDBACK

#### **EXAMPLES OF BUS STOP AMENITIES PROPOSED**













## PROGRESS AND COMMUNITY

#### ART, HISTORY, AND PLACEMAKING

#### Community preferences

- Modest but eye-catching art/displays at town entrance points
- Small-scale artwork, historical markers, and wayfinding

#### **Example artwork, historical, and wayfinding installations**











#### WHAT'S INCLUDED?

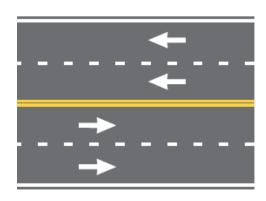
Complete rebuild of the roadway that accounts for current and future

needs, including:

two northbound lanes;

• two southbound lanes;

- turn lanes at Sun Valley Road; and
- designated turn lanes at 1st and 5th Streets.







### WHAT'S INCLUDED? (Continued)

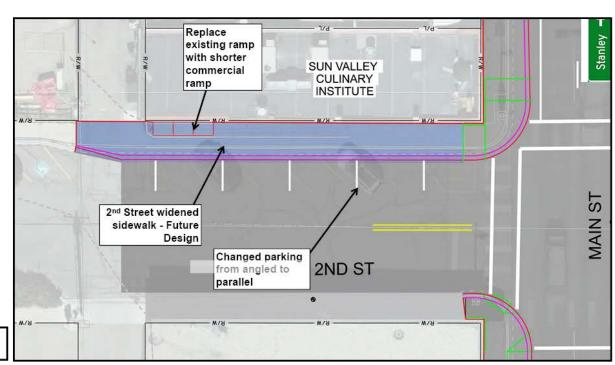
• Sidewalk and streetscape improvements where possible

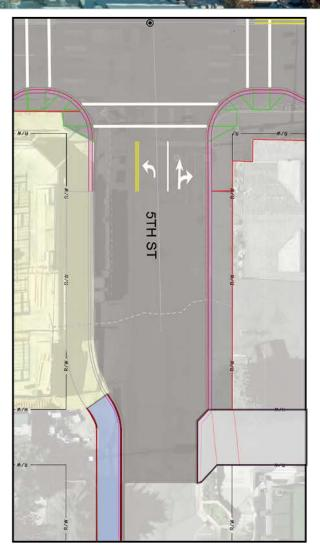




#### WHAT'S INCLUDED? (Continued)

- 2<sup>nd</sup> Street sidewalk improvements (south of Culinary Institute)
- 5<sup>th</sup> Street sidewalk infill and bulbouts





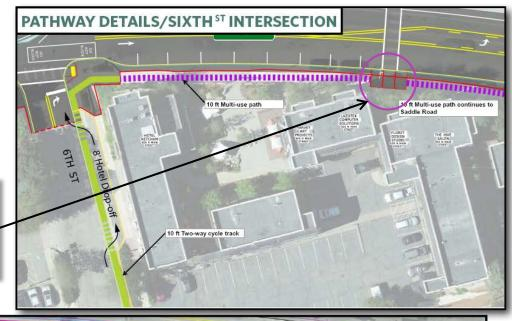
SIDEWALK IMPROVEMENTS



#### WHAT'S INCLUDED? (Continued)

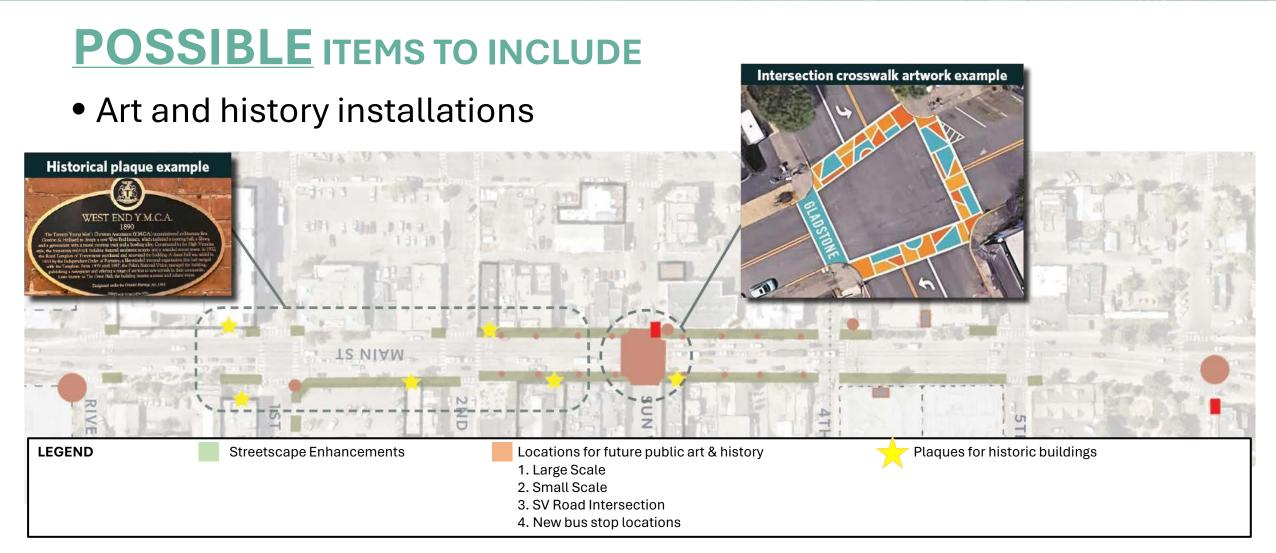
 Multi-use pathway from 6<sup>th</sup> street to the cemetery

Section after Hotel Ketchum may be deferred if budget restraints occur











### ITEMS THAT ARE **NOT** INCLUDED

- 5th Street alleyway and drainage improvements
- Multiuse pathway from the Cemetery to Saddle Rd (deferred for 2027 ITD roadway rebuild)





#### **BUSINESS INPUT AND CONCERNS**

- **During construction:** customer, employee, ADA, and delivery access
- **After construction:** private property improvements maintenance, repairs, and snow/trash removal
- City provided services for Main Street businesses during construction
  - Pedestrian access
  - Delivery access via alleyways
  - Publicity regarding business access
  - Ensuring construction only takes place on scheduled dates/times

**Example construction** pathway for access



Example bulbout/
snowmelt construction

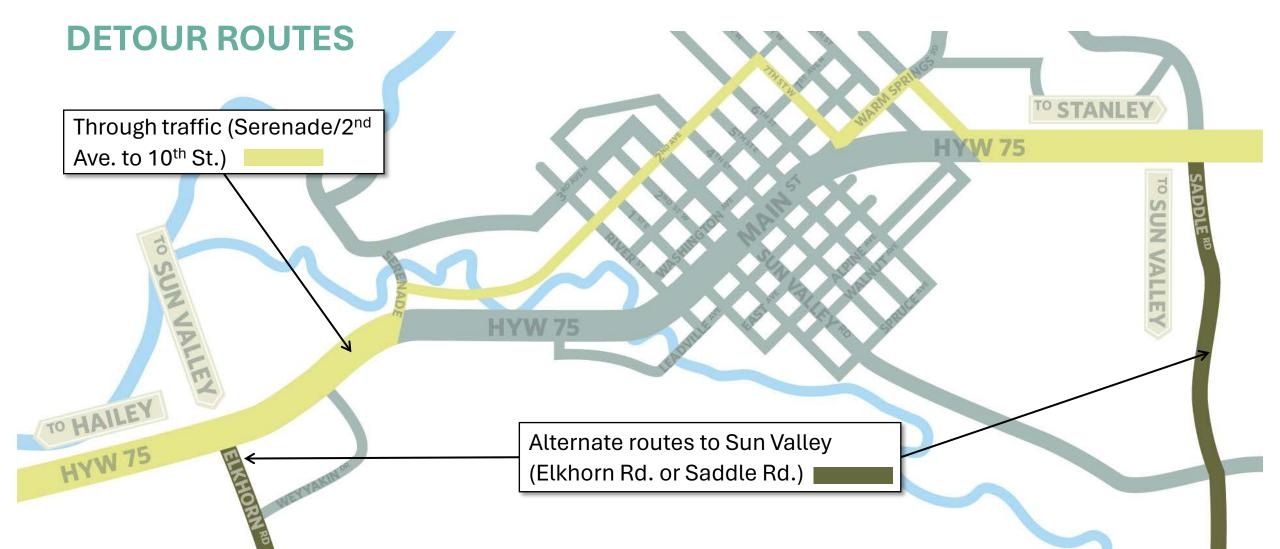




#### **PROJECT DURATION**

 April through the end of October 2024 The community supports the completion of the project as quickly as possible, even if construction takes place at night.







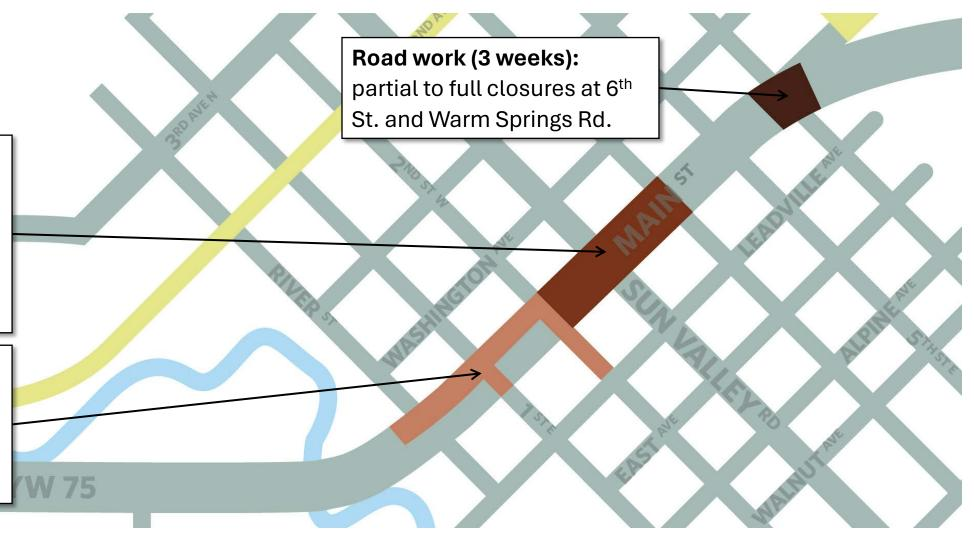
### PHASE 1: APRIL

#### Waterline (4 weeks):

all lanes from 2<sup>nd</sup> to 4<sup>th</sup>, one block at a time, with intersection interruptions at 2<sup>nd</sup>, 4<sup>th</sup>, and Sun Valley Rd.

#### **Electrical (2 weeks):**

southbound lanes closed with interruptions at 1<sup>st</sup> and 2<sup>nd</sup> St.





### PHASE 2: MAY AND JUNE

Road/sidewalk work (6 weeks): one lane each side to full closure, 2<sup>nd</sup> to

4<sup>th</sup> St.

Sidewalk construction example

#### **Bulbouts (2 weeks):**

one lane closed around each bulbout at 5<sup>th</sup> St.

**Drainage (2 weeks):** one lane closed on 5<sup>th</sup> St.

Road work (2 weeks): partial to full closure at Sun Valley Rd.



### PHASE 3: JULY AND AUGUST

Bulbouts and bike/pedestrian improvements: one lane closed around each bulbout

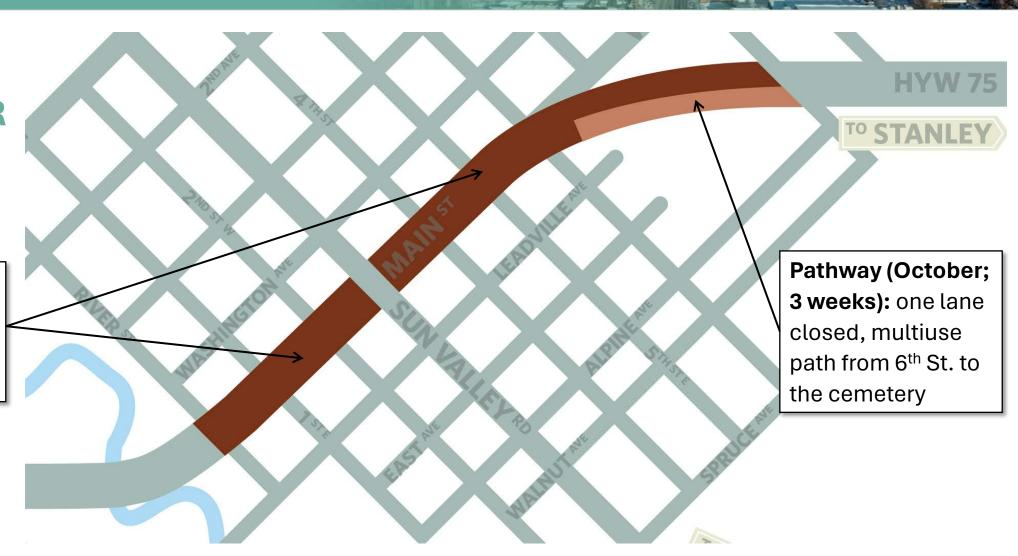






PHASE 4:
SEPTEMBER
AND
OCTOBER

Road base and paving (3-4 weeks): lane reductions to full closure





### DAYS CONSTRUCTION WON'T HAPPEN

- Friday, May 24-Monday, May 27 (Memorial Day)
- Thursday, July 4 (Independence Day)
- Friday, August 30-Monday, September 2 (Wagon Days/Labor Day)
- Wednesday, October 2-Sunday, October 6 (Trailing of the Sheep)





#### **INCOME**

\$7,000,000 (ITD) \$1,100,00 (City of Ketchum TBD (Ketchum URA)

\$8,100,000 Total

#### **EXPENSES**

#### Scenario 1

- Inspection
- Design
- Roadway
- Streetscape/sidewalks
- Power line relocation

#### Scenario 2

- Inspection
- Design
- Roadway
- Streetscape/sidewalks
- Power line relocation
- Sidewalk Improvements at 2nd St (South of Culinary Institute)
- Sidewalk improvements at 5th St

#### \$9,229,000 Total

(\$1,129,000)

#### Scenario 3

- Design
- Roadway
- Streetscape/sidewalks
- Power line relocation
- Sidewalk Improvements at 2nd St (South of Culinary Institute)
- Sidewalk improvements at 5th St
- Basic art/history installations
- Basic bus stop improvements

\$8,744,000 Total

(\$644,000)

\$9,502,000 Total

(\$1,402,000)



## KETCHUM'S COMPREHENSIVE PLAN AND CODE UPDATE PROJECT IS UNDERWAY!

- The Comprehensive Plan identifies the community's vision for the city's future and outlines goals and policies to achieve it.
- This framework is used to adapt the City Code, which is used to govern aspects of city operations and development.

#### **GET INVOLVED!**

Learn more or provide input at projectketchum.org/cohesive-ketchum



#### **COMMENTS, QUESTIONS, AND COMMUNITY SURVEY**

- 1. Overall, do you approve of the final design for Main Street?
- 2. Overall, do you support the presented budget priorities?
- 3. Overall, do you agree with the proposed construction phasing, timeframe, and traffic/access management plan, which may result in full road closures but allow the project to be completed faster?
- 4. Any there any other items we've missed or things you'd like considered?

Physical surveys have been handed out or submit your answers online:

surveymonkey.com/r/PMS90design





#### **NEXT STEPS**

- February 20: Joint KURA/City Council meeting
  - Approval of final project scope and bid documents
- February-early March: project out for bid
- March 18: KURA meeting
- March 20: Special City Council meeting to approve project bid/contract
- Early April: construction begins

Materials and survey results from past presentations are available at <a href="main-street">projectketchum.org/main-street</a>